How To View Real-Time Precipitation Information Across Southeast Alaska: Meso-West demonstration

Aaron Jacobs
Senior Service Hydrologist/Meteorologist
NWS Juneau

Contact information:

<u>aaron.jacobs@noaa.gov</u> 907-790-6821

What is MesoWest

https://mesowest.utah.edu/

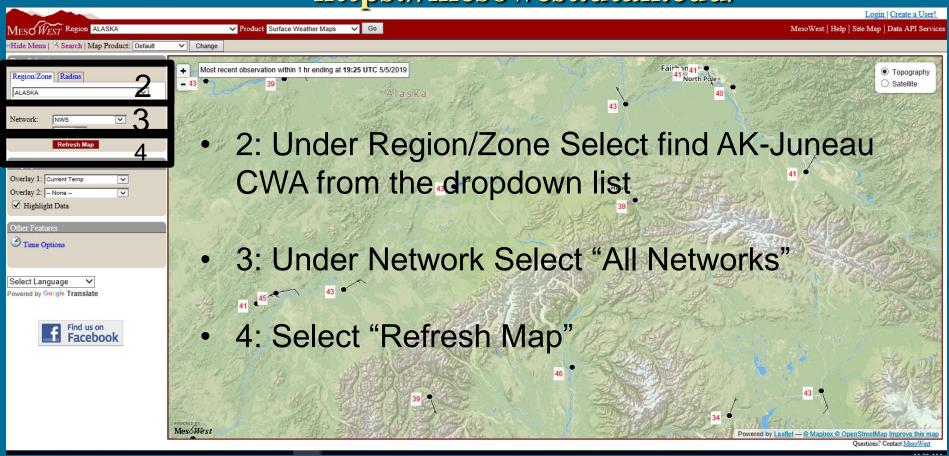
• <u>MesoWest</u> has been designed for use by National Weather Service meteorologists and other professionals.

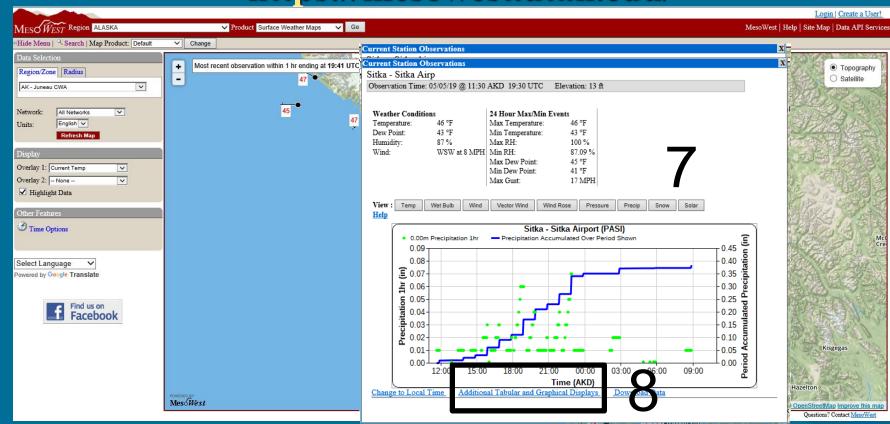
 The purpose of this site is to provide quick access to current data for a desired location.

https://mesowest.utah.edu/

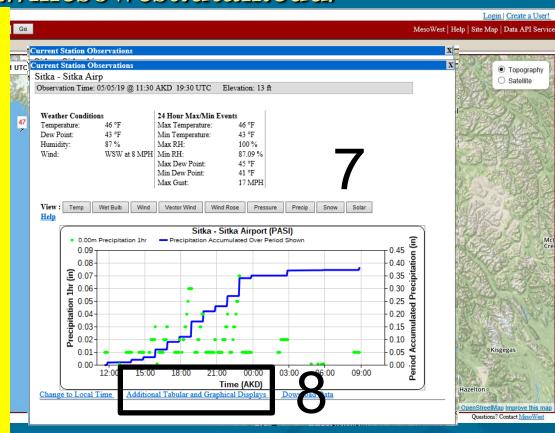


1: Select Alaska





- 5: Hover your cursor over a site(black dot) to get current basic weather info(Time, Wind, Temp, Dew point, RH)
- 6: Left click on site to get 24hr time series
- 7: Select Precip to get 24hr rainfall
- 8: To get "additional Tabular & Graphical Display



How To Access MesoWest **Data For Southeast Alaska** https://mesowest.utah.edu/



Region Alaska GCA

✓ Product Surface Weather Maps ✓ Go

STATION INFO

NAME: Sitka - Sitka Airport LATITUDE: 57.04800 LONGITUDE: -135,36470 ELEVATION: 13 ft MNET: NWS/FAA LAND COVER: Avail for CONUS stns only DATA COURTESY OF: National Weather Service



Find us on Facebook



Change to Weather Map Change to Graphical Display Change to Metric Units Change to UTC Time Change Date/Time

Download Data

ORIGINAL PRODUCTS

Original Tabular Display Original Graphical Display

MORE INFO

https://mesowest.utah.edu/

Weather Conditions for PASI

Current Time: 05/05/2019 11:55 AKD

Most Recent Weather Conditions at: 05/05/2019 11:45 AKD

Graphical Links	11:45	Max Since 0:00 (AKD)	Min Since 0:00 (AKD)	24 Hour Maximum	24 Hour Minimum
2.0m Temperature	46.4° F	46.4 at 11:45	44.1 at 4:53	46.4 at 11:45	42.8 at 19:50
2.0m Dew Point	42.8° F	45.0 at 1:49	42.8 at 11:45	45.0 at 1:49	41.0 at 20:55
2.0m Wet bulb temperature	44.6° F	45.5 at 10:25	43.7 at 9:25	45.5 at 10:25	42.0 at 19:50
2.0m Relative Humidity	87%	100 at 9:45	87 at 11:45	100 at 9:45	87 at 11:45
10.0m Wind Speed	6.9 mph	11.5 at 4:10	0.0 at 10:00	15.0 at 20:05	0.0 at 10:00
10.0m Wind Direction	SW	-	-	-	-
<u>Pressure</u>	30.07 in	30.07 at 11:45	29.99 at 4:00	30.12 at 12:35	29.98 at 23:40
<u>Altimeter</u>	30.08 in	30.08 at 11:45	30.00 at 4:00	30.13 at 12:35	29.99 at 23:40
Weather conditions	Mostly Cloudy	-	-	-	_
<u>Visibility</u>	10.00 miles	10.00 at 11:45	3.00 at 9:20	10.00 at 11:45	1.50 at 22:55
Ceiling	2600 feet	4300 at 0:55	800 at 1:55	4300 at 0:55	700 at 23:35

The maxima/minima values above are calculated from the available observations and may not be official. More information is available here.

ASOS/AWOS Station Summary (Help)	Last Reported	Max/Min Values Last 24 Hours	
Station 6 Hr High Temperature	46.0° F (9:53 AKD 05/05) 46.0° F (9:53 AKD 05		
Station 6 Hr Low Temperature	44.1° F (9:53 AKD 05/05)	43.0° F (21:53 AKD 05/04)	
Station 24 Hr High Temperature	46.0° F (0:53 AKD 05/05)	-	
Station 24 Hr Low Temperature	42.1° F (0:53 AKD 05/05)	-	
Station Peak Wind Speed	-	17.3 mph (23:30 AKD 05/04)	

^{**} The report times listed are when the value was reported by the station, not necessarily the time the value was actually measured.

Estimated Accumulated Precipitation	Since 0:00 (AKD)	24 Hours	
Precipitation 1hr	0.03 in	0.38 in	
Precipitation 6hr	0.11 in	0.38 in	

How To Access MesoWest **Data For Southeast Alaska** https://mesowest.utah.edu/

 $Meso\widetilde{West}$

Region Alaska GCA

✓ Product Surface Weather Maps ✓ Go

r Conditions at: 05/05/2019 11:45 AKD

ons for PASI

9 11:55 AKD

9:Change Date/Time and Change

Visibility

to Graphical Display

cs	11:45	Max Since 0:00 (AKD)	Min Since 0:00 (AKD)	24 Hour Maximum	24 Hour Minimum
<u>ire</u>	46.4° F	46.4 at 11:45	44.1 at 4:53	46.4 at 11:45	42.8 at 19:50
<u>ıt</u>	42.8° F	45.0 at 1:49	42.8 at 11:45	45.0 at 1:49	41.0 at 20:55
<u>erature</u>	44.6° F	45.5 at 10:25	43.7 at 9:25	45.5 at 10:25	42.0 at 19:50
<u> iidity</u>	87%	100 at 9:45	87 at 11:45	100 at 9:45	87 at 11:45
e <u>ed</u>	6.9 mph	11.5 at 4:10	0.0 at 10:00	15.0 at 20:05	0.0 at 10:00
ction	SW	-	-	-	-
	30.07 in	30.07 at 11:45	29.99 at 4:00	30.12 at 12:35	29.98 at 23:40
	30.08 in	30.08 at 11:45	30.00 at 4:00	30.13 at 12:35	29.99 at 23:40
ons	Mostly Cloudy	-	-	-	-
7	10.00 miles	10.00 at 11:45	3.00 at 9:20	10.00 at 11:45	1.50 at 22:55
	2600 feet	4300 at 0:55	800 at 1:55	4300 at 0:55	700 at 23:35

The maxima/minima values above are calculated from the available observations and may not be official. More information is available here

Download Data

ORIGINAL PRODUCTS

Original Tabular Display Original Graphical Display

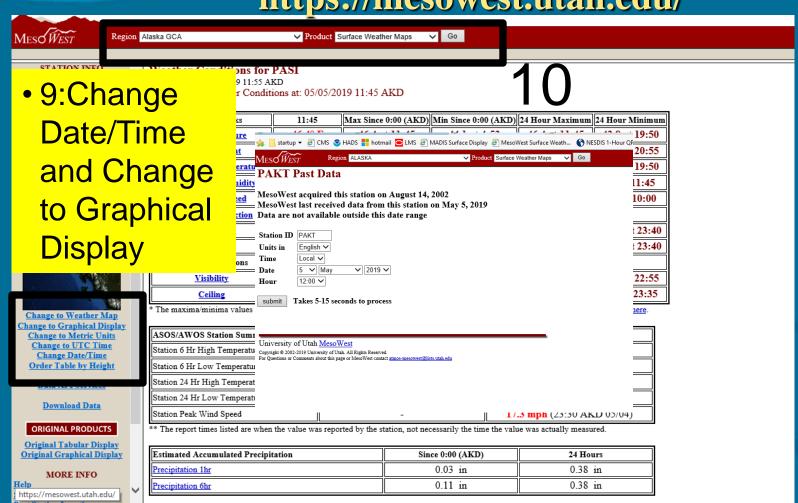
MORE INFO

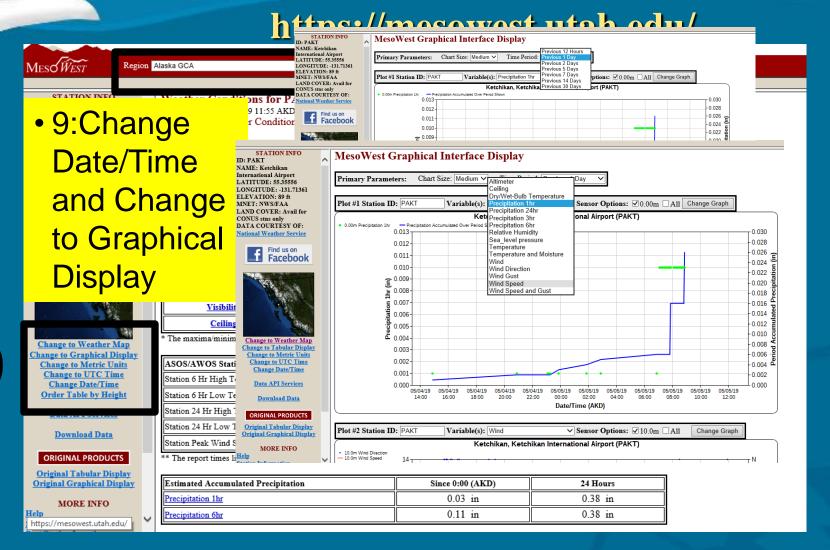
Last Reported	Max/Min Values Last 24 Hours	
46.0° F (9:53 AKD 05/05)	46.0° F (9:53 AKD 05/05)	
44.1° F (9:53 AKD 05/05)	43.0° F (21:53 AKD 05/04)	
46.0° F (0:53 AKD 05/05)	-	
42.1° F (0:53 AKD 05/05)	-	
-	17.3 mph (23:30 AKD 05/04)	
	46.0° F (9:53 AKD 05/05) 44.1° F (9:53 AKD 05/05) 46.0° F (0:53 AKD 05/05)	

^{**} The report times listed are when the value was reported by the station, not necessarily the time the value was actually measured.

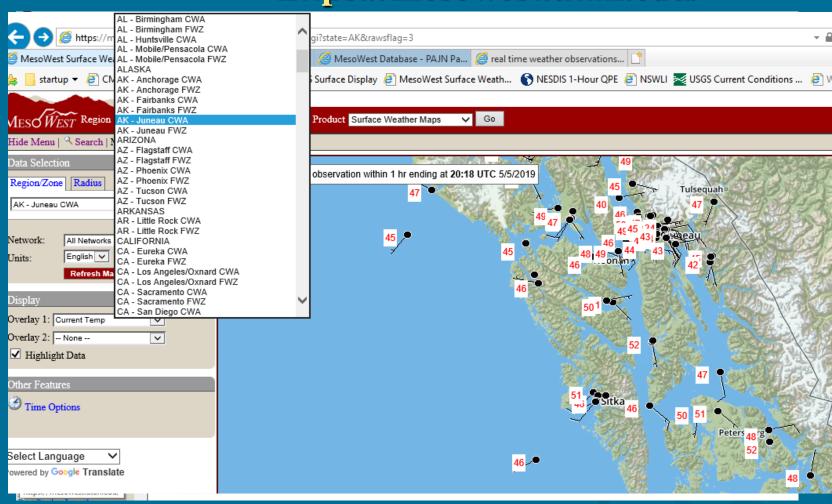
Estimated Accumulated Precipitation	Since 0:00 (AKD)	24 Hours
Precipitation 1hr	0.03 in	0.38 in
Precipitation 6hr	0.11 in	0.38 in

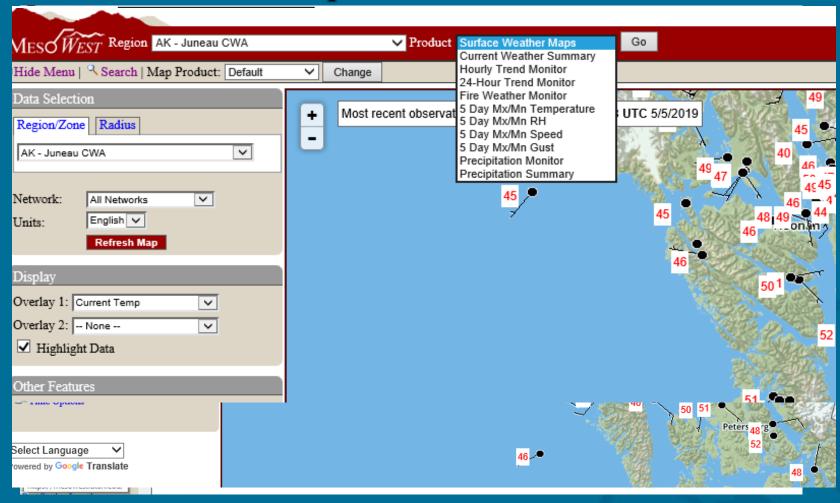
How To Access MesoWest Data For Southeast Alaska https://mesowest.utah.edu/

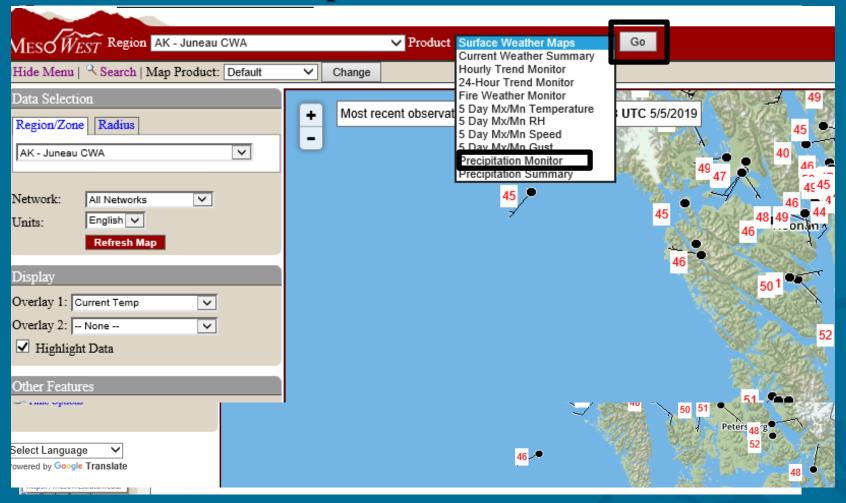


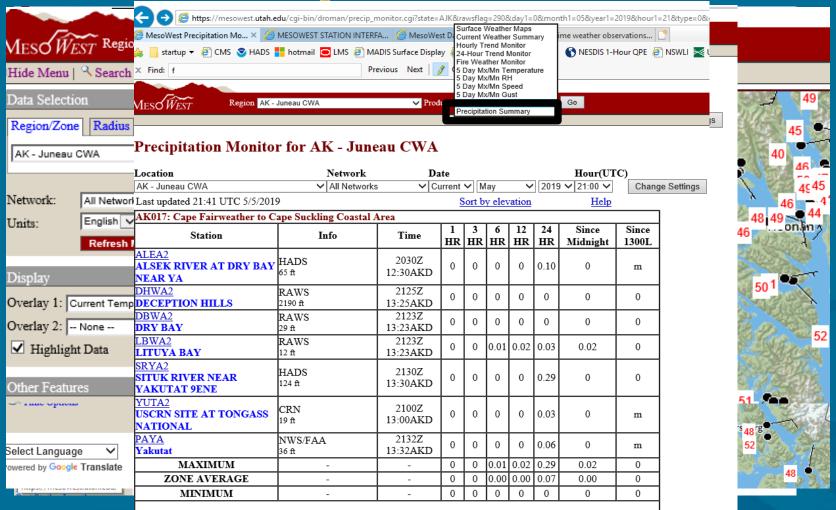


C

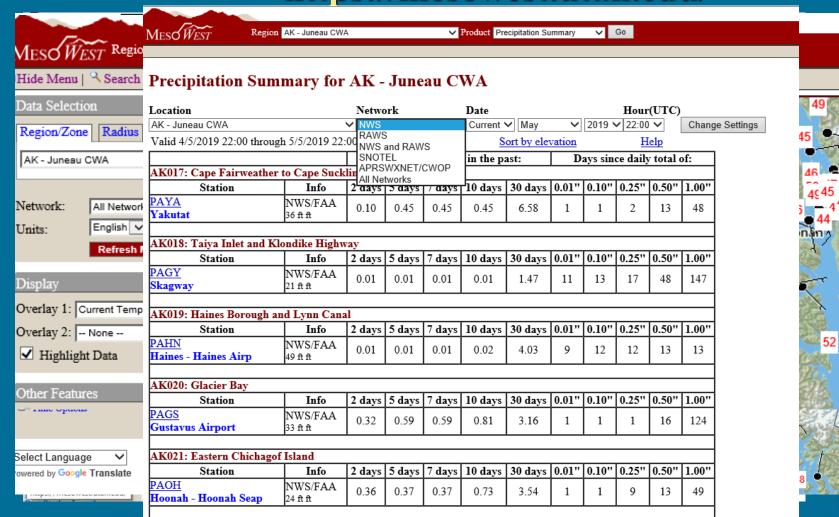








How To Access MesoWest Data For Southeast Alaska https://mesowest.utah.edu/



Thank you for your time.

Are there any questions?

Contact information:

aaron.jacobs@noaa.gov 907-790-6821