## Westwide Cooperative Snow Survey Program Natural Resources Conservation Service






- First recorded measurement in Alaska April 30<sup>th</sup>, 1951 at what is now the Moraine SNOTEL site
- Southeast Alaska snow measurement sites began to be measured in the mid-1960's

## What is the Alaska Snow Survey Program?

". . . provides agricultural water users and other water management groups in the western states area with water supply forecasts to enable them to plan for efficient water management. The program also provides the public and the scientific community with a data base that can be used to accurately determine the extent of the snow resource."

-7 CFR Chapter IV, Part 612

## Two types of sites in Southeast: Snow Courses and SNOTEL (SNOw TELemetery)

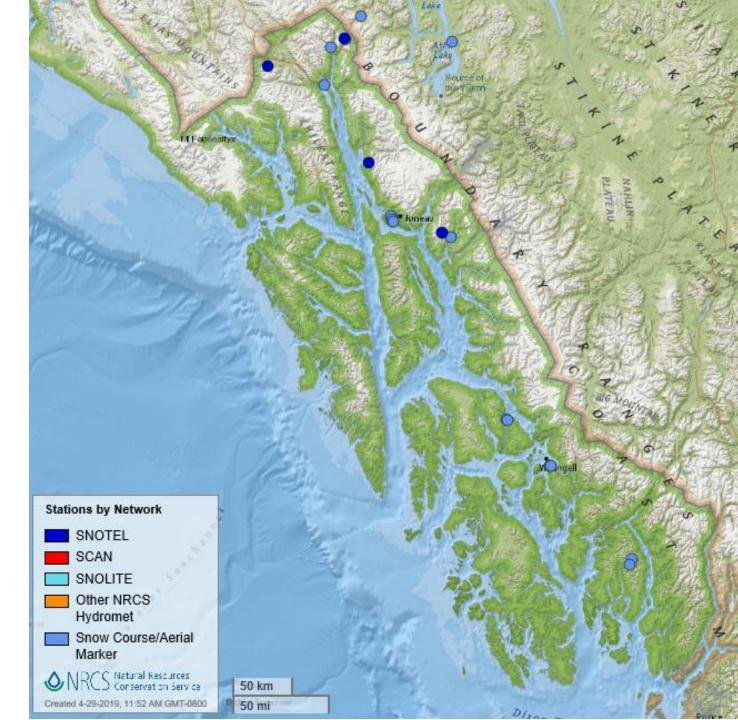




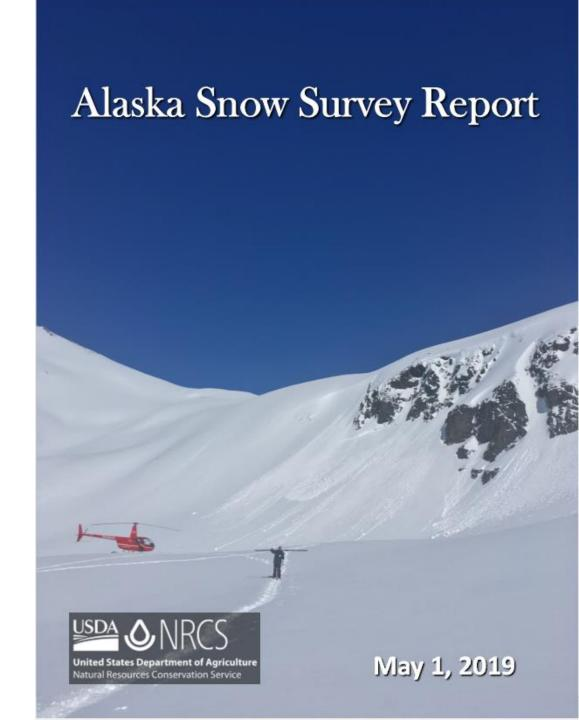


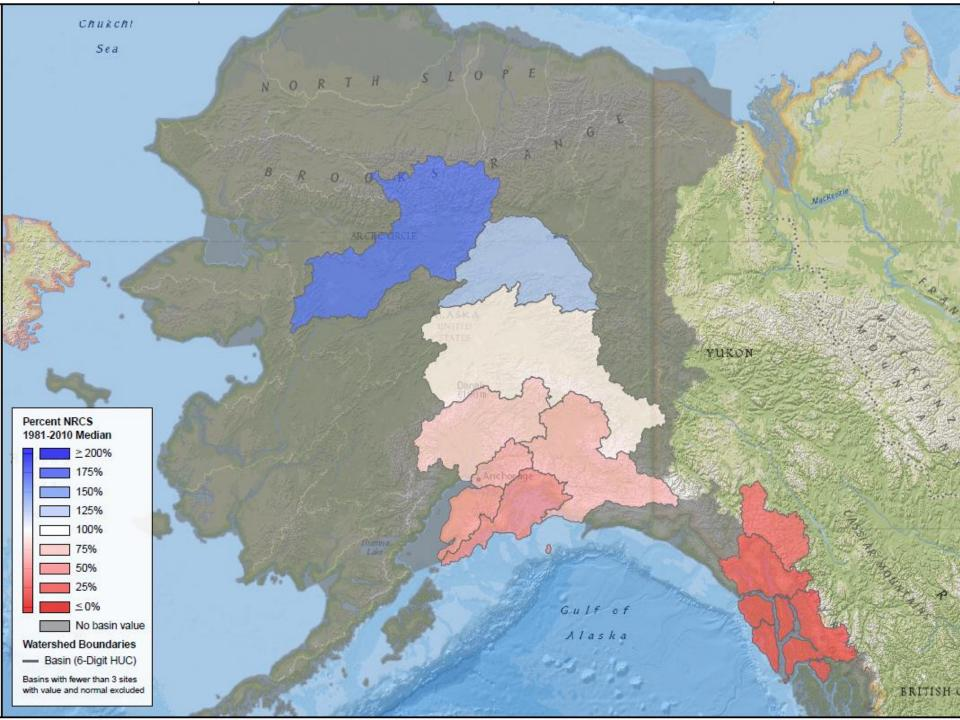


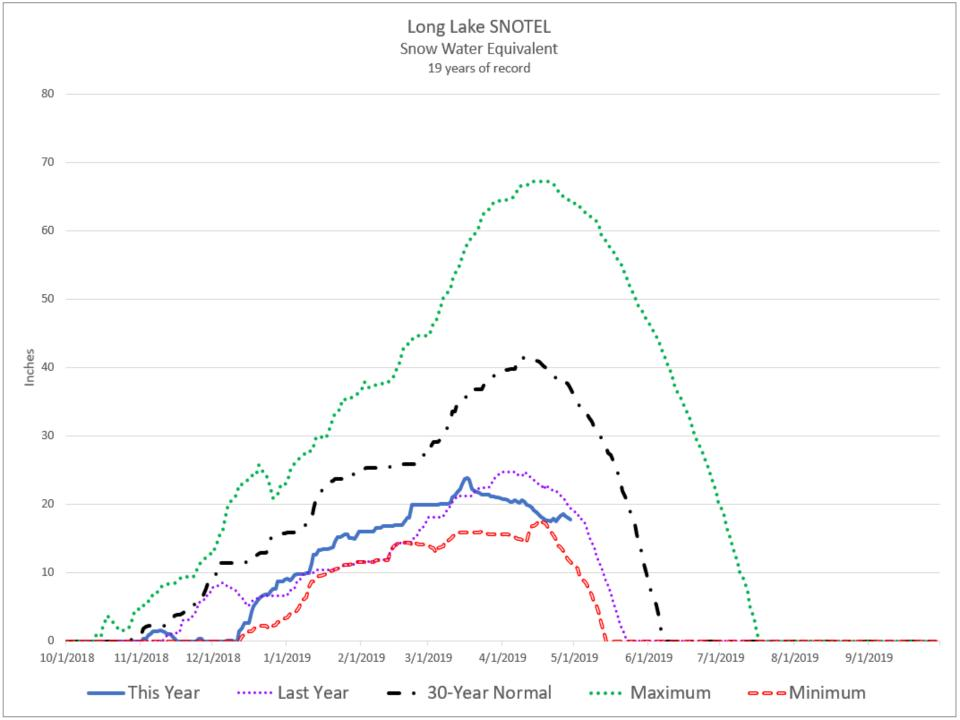
Where is snow measured?



What do we do with the data?







## Historic Data

